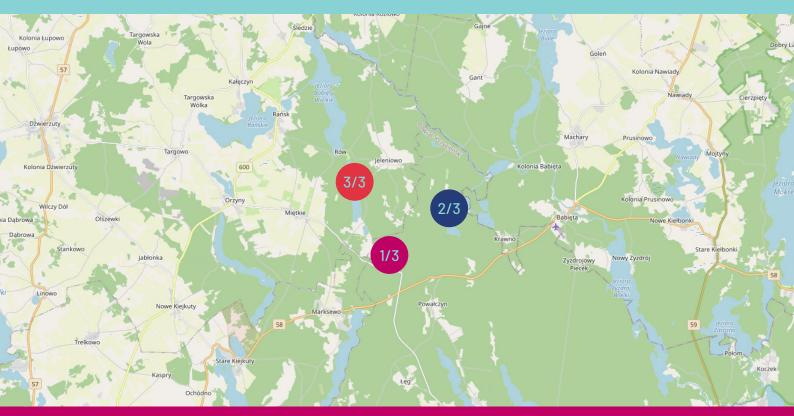




ABSTRACT


Get ready for an unforgettable experience! At the beginning of July, we invite you to the third edition of Mazury Cup - in the very heart of the wild Masuria. Unique areas, never used in orienteering before, are waiting to be discovered - beautiful forests, labyrinths of post-glacial relief and crystal clear lakes. This is the perfect opportunity to cut yourself off from everyday life and immerse yourself in the pristine, Masurian nature, embellished with the idyllic atmosphere of the beginning of summer. Mazury Cup is more than just an orienteering event - it is an adventure that will remain in your memory for a long time. We officially invite you and see you at the start!

- Wojtek Dwojak and Jacek Morawski









middle distance 4.07.2025 long distance 5.07.2025 chasing start 6.07.2025

ORGANIZERS

Dolnośląski Związek Orientacji Sportowej ul. Borowska 1-3 50-529 Wrocław, Poland

Fundacja Slow Event ul. Lindleya 16 02-013 Warszawa, Poland

ORGANIZING COMMITTEE

Event Director Main Referee IOF Adviser/Controller Start SPORTident Cartography Wojciech Dwojak Jacek Morawski Tadeusz Piłkowski Arleta Sosenko Marcin Leśnicki Wojciech Dwojak, Jacek Morawski

PARTNERS

International Orienteering Federation Polish Orienteering Association Forest Inpectorate Strzałowo Dźwierzuty Commune

EVENT RANK

3-stage individual national ranking event, KM21E classes with WRE status during stage 1.







WATER

There will be self-service refreshment points for longest classes competitors during 2nd and 3rd stage. Refreshment points will be located on a leg between controls and marked on the map. In addition, during 1st stage elite classes will have a refreshment point in approx. 65% of their courses. All refreshment points will provide potable water.

START PROCEDURE

- SI clear before start boxes
- -3′ SI check
- -2' control descriptions
- -1' maps (athlete can take the map in the moment of the start beep on the clock)
- 60-100 m marked route from timed start to start triangle



TIME LIMIT

Stage 1	120 minutes
Stage 2	180 minutes
Stage 3	120 minutes

Enka and Rodzinna courses will be marked with orange ribbons.

Two maps will be prepared at the start for each registered competitor in Rodzinna class - one for the child, the other one for the parent.

KM10

During 1st and 2nd stage there will be a short marked route on KM10 courses. It will be marked with a marked route symbol on the map (dotted line instead of solid line) and with orange ribbons in the forest.



OPEN CLASSES

There is no start time assignment for open classes, you can start in the first two hours of the start time (00-120').

Participants competing in both sport classes and open classes with children are asked to do the sport classes course first in order to maintain fair play rules.

PUNCHING SYSTEM

SPORTident system in AIR+ mode will be used for punching during the event.

CONTROL DESCRIPTIONS

Printed on the map and separate descriptions available at start.





CHASING START

3rd stage will include a chasing start for all classes (apart from open classes). Competitors in each class will start in accordance with the following rules:

- the clock at the entrance to the first start box will be set to -5',

- the best competitor after two stages in each class starts as the first one,

- the next competitors in each class start according to the time losses to the leader (up to 30 minutes loss),

- competitors who are more than 30 minutes behind the leader after two stages start in the interval start.

The final order in the general classification of Mazury Cup in all classes with a chasing start during the 3rd stage will be determined by the punch time from the SPORTident FINISH station.

ENVIRONMENT

Respecting the surrounding nature is extremely important, therefore during the competition we will try to reduce the negative impact of our event on the environment as much as possible – we will try to minimize the amount of generated waste and replace plastic with paper products where possible. You can also help us with this – bring your own reusable cups for water at the finish line.

WASTE SEPARATION

Waste separation will be carried out during the event – clearly marked bins for bio, mixed, plastic, paper, and glass waste will be available in the Event Center. Please use them carefully and dispose of your waste in the appropriate containers – let's take care of the cleanliness and natural environment of the Masurian region together!

WRE

1st stage in KM21E classes will be a World Ranking Event race. More information concerning the WRE can be found in the latter part of this bulletin.



CAFETERIA

There will be a cafeteria during each stage at the Event Center. Simple barbecue dishes, snacks and drinks will be offered.

4-6.07.2025





TOILETS

Toilets will be available only in Event Center.

KID'S ZONE

There will be Kid's zone with attractions for the youngest organized at each stage at the Event Center. Also, a special Mini-O course for children located next to the Event Center will be available. Both Kid's zone and Mini-O will be free of charge and available to all willing children without prior registration.

MAPS

	STAGE 01	STAGE 02	STAGE 03
Rodzinna, Enka, Krótka	1:7 500 e-2,5 m 210x297 mm	1:7 500 e-2,5 m 210x297 mm	1:7 500 e-2,5 m 210x297 mm
KM50-75	1:7 500 e-2,5 m 297x420 mm	1:7 500 e-2,5 m 420x297 mm	1:7 500 e-2,5 m 297x420 mm
Remaining classes	1:10 000 e-2,5 m 210x297 mm	1:10 000 e-2,5 m 420x297 mm	1:10 000 e-2,5 m 210x297 mm

All maps prepared according to ISOM 2017-2 in 2025. Digital print, sealed in plastic bags.

Maps will not be collected at the finish, so please follow fair play rules and do not show the maps to competitors who have not already started.

4-6.07.2025





FEES

	KM10-14 Rodzinna Enka	KM16-20 KM65 and older Krótka Średnia	KM21-60 Challenge Ultra
1st deadline	20 PLN / stage	35 PLN / stage	50 PLN / stage
30.04.2025	60 PLN / 3 stages	105 PLN / 3 stages	150 PLN / 3 stages
2nd deadline	25 PLN / stage	40 PLN / stage	60 PLN / stage
23.06.2025	75 PLN / 3 stages	120 PLN / 3 stages	180 PLN / 3 stages
late entry	30 PLN / stage	45 PLN / stage	70 PLN / stage
	90 PLN / 3 stages	135 PLN / 3 stages	210 PLN / 3 stages

PRIZE

Gifts and diplomas for the TOP3 participants in each class in the general classification after three stages will be awarded. All K10, M10, Enka and Rodzinna class participants will be awarded small gifts.

Prize-giving ceremony is scheduled for 14:00 on Sunday. Winners will be awarded in the following order: veterans, children, juniors, seniors.

PAYMENTS

Dolnośląski Związek Orientacji Sportowej ul. Borowska 1-3 50-529 Wrocław Poland IBAN : PL8711602202000000230177716 SWIFT: BIGBPLPW

Please include participant details (name and club) and "Mazury" word in bank transfer description.

The validity of the entry within a given deadline is determined by entry fee payment to the organizer's account, not by the fact of just registering an entry via entry system.

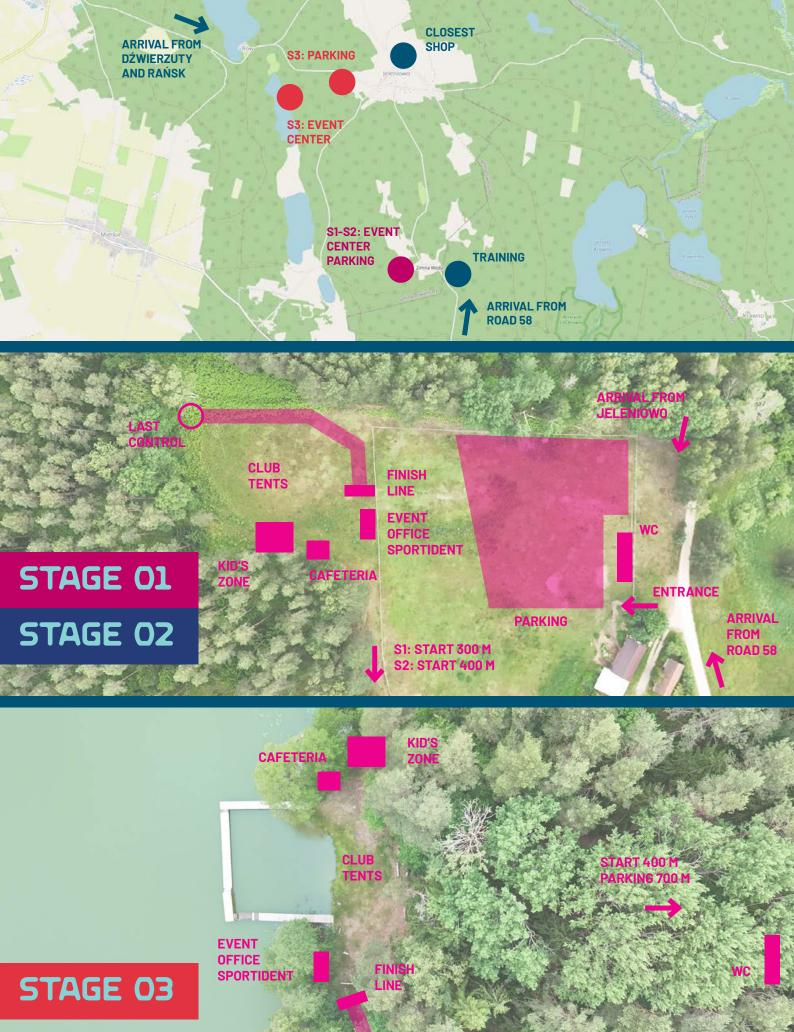
ADDITIONAL INFORMATION

- The organizer provides medical care during the event.
- The organizer has a valid third party insurance.
- The organizer is not responsible for individual insurance of the participants.
- The organizer is not financially responsible for any items lost during the event.
- The organizer reserves the right to change the event program, as well as to cancel the event due to force majeure.
- The organizer reserves the right to the final interpretation of this Bulletin.
- By registering for the event you consent to the publication of your image on the website mazurycup.pl, in the organizer's social media and in other promotional materials.
- By registering for the event you accept this Bulletin.
- Further information about the event can be found at mazurycup.pl.



4-6.07.2025





4-6.07.2025



STAGE 01



4.07.2025

The first stage will take you to the heart of a virgin terrain, offering unique micro-relief, requiring above-average alertness and technical perfection throughout the race. Varied forest, characterized by subtle changes in the terrain height, will make every step require concentration - the speed must be perfectly balanced with precision. During this stage you will feel how the raw beauty of Masuria draws you in and tests your skills at every step!

300 m from Event Center to start,

PROGRAM

16:30 20:00 first start finish closing




Free car parking located on the same meadow as Event Center.

CUP.

LOCATION

Meadow in Zimna Woda settlement GPS: 53.670711, 21.160036



4-6.07.2025

follow red ribbons

START

STAGE 02

2/3 JEZIORO KRAWNO

long distance 5.07.2025

During the second stage, you will come face to face with the wild and untamed nature of Masuria. Here, you will encounter wetlands and labyrinths of denser forest, which will be a demanding opponent that will test you both in terms of navigation and the ability to make quick decisions at key moments. During this race every stumble will distance you from the finish line, and every wellchosen route-choice will bring you closer to the final victory.

START

400 m from Event Center to start, follow red ribbons



PROGRAM

11:00 16:00 first start finish closing



PARKING

Free car parking located on the same meadow as Event Center.

LOCATION

Meadow in Zimna Woda settlement GPS: 53.670711, 21.160036









LOCATION

Beach by Słupek Lake GPS: 53.690419, 21.135897



The third stage is a dynamic finish to the event, which will test both your speed and alertness. The courses will lead through fast terrain, where a momentary lack of attention can cost you precious seconds. Approaching the shore of Słupek Lake, you will come across a steep slope with micro-relief that will become the final test of your technical skills. The finish line, located on the beach of the lake, will be the true crowning of the competition, offering beautiful views and the satisfaction of overcoming the Masurian challenge.

START

400 m from Event Center to start, follow red ribbons



PROGRAM

10:30 14:00

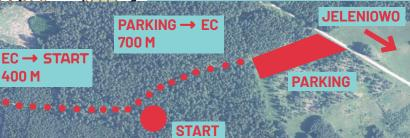
EVENT

CENTER

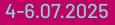
first start finish closing



Free car parking located 700 m from **Event Center.** GPS: 53.691555, 21.147166



PARKING





400 M

WRE APPENDIX





VISAS

According to current regulations, citizens of some countries must obtain a visa in order to enter Poland. Please check the following website for more information:

https://www.gov.pl/web/diplomacy/visas

Visas should be applied for at your closest Polish embassy. Please note that conditions of entry may change. All participants are advised to keep themselves updated on the situation by consulting their local Polish embassy.

CLIMATE

Temperature for July in Jeleniowo vary between 17 and 29 °C with an average of 23 °C. Average rainfall for July is 60 mm with 8 rainy days during a month. The weather can be anything from warm and sunny to windy and rainy.

GPS-ENABLED DEVICES

GPS-enabled devices (watches etc.) can be carried provided that they are not used for communication or navigation.

CONTROL DESCRIPTIONS

The dimensions of control descriptions are as follows:K21E5,0 x 14,5 cmM21E5,0 x 14,5 cm

TRAINING

We provide one training map that will allow you to get familiar with the specifics of Masuria terrain. At your disposal there is both a training course and an all controls map. Training map files are available free of charge for self-printing: https://mazurycup.pl/en/trainings/

Also, we provide free training maps from previous editions of Mazury Cup available on our website:

https://mazurycup.pl/en/maps/

ENTRIES

Nation	K21E	M21E
Finland		1
Hong Kong		2
Lithuania	1	2
Poland	10	16
Spain	2	2
TOTAL	13	23

TRANSPORT

No transport offered by the organizers.

WINNING TIME

30-35 minutes for both KM21E classes.

JURY

Karol Galicz Michał Olejnik Bartosz Pawlak

COMPLAINTS

Compaints must be submitted in writing at the Event Office no later than 15 minutes after the full results have been published.

4-6.07.2025



COURSE DETAILS			

	1/3	2/3	3/3
	ZIMNA WODA	JEZIORO KRAWNO	JEZIORO SŁUPEK
1/10	∽ ^o 2,0 km	▽ ^O 2,7 km	▽ ^O 2,3 km
К10	☑ 8 PK ☑ 35 m	☑ 9 PK ☑ 55 m	☑ 8 PK ☑ 30 m
	3 33 m		3 30 m
К12	▽ ^O 2,3 km	∇ ^O 3,3 km	∇ ^O 2,7 km
		☑ 11 PK ☑ 60 m	☑ 8 PK ☑ 40 m
K14	▽ ^O 3,2 km ☑ 13 PK	▽ ^O 4,0 km ☑ 9 PK	▽ ^O 3,2 km ☑ 9 PK
	∠ 65 m	∠ 75 m	∠ 45 m
	∇ ^O 3,6 km	∽ ^o 5,0 km	∇ ^O 4,6 km
K16	✓ 5,6 Km	✓ 5,0 Km	✓ 4,0 Km
	🚄 75 m	🚄 95 m	🚄 75 m
	√ ^O 3,8 km	▽ ^O 5,6 km	∕~ ^O 5,0 km
K18	16 PK	15 PK	🗖 14 PK
	🍊 90 m	🍊 110 m	🍊 80 m
	▽ ^O 4,1 km	▽ ^O 7,2 km	∕ <mark>∽</mark> 0 5,5 km
K20	☑ 17 PK ☑ 90 m	☑ 16 PK ☑ 120 m	☑ 18 PK ☑ 95 m
K21	√ ^{-O} 4,0 km ☑ 16 PK	▽ ^O 6,6 km ☑ 16 PK	∽ ^o 5,6 km ☑ 14 PK
	∠ 85 m	∠ 120 m	∠ 85 m
	∽ ^o 5,1 km	▽ ^O 8,4 km	▽ ^O 7,1 km
K21E	23 PK	✓ 0,4 Km	■ 18 PK
	🚄 110 m	🚄 160 m	🚄 120 m
	▽ ^O 3,8 km	∽ ^o 5,6 km	∽ ^O 5,0 km
K35	🚺 16 PK	15 PK	🚺 14 PK
	🍊 90 m	🍊 110 m	🍊 80 m
K40	∇ ^O 3,6 km	∽ ^o 5,0 km	∇ ^O 4,6 km
NHU		☑ 12 PK ☑ 95 m	☑ 12 PK ☑ 75 m
K45	▽ ^O 3,5 km ☑ 14 PK	▽ ^O 4,5 km ☑ 12 PK	∽ ^o 4,4 km ☑ 12 PK
	∠ 70 m	2 95 m	∠ 70 m



	1/3	2/3	3/3
	ZIMNA	JEZIORO	JEZIORO
	WODA	KRAWNO	SŁUPEK
K50	▽ ^O 3,4 km	▽ ^O 4,4 km	▽ ^Ϙ 3,7 km
	☑ 12 PK	☑ 12 PK	☑ 9 PK
	☑ 65 m	☑ 90 m	☑ 55 m
K55	 ✓^O 2,9 km ✓ 13 PK ✓ 60 m 	▽ ^O 3,8 km ☑ 9 PK ☑ 75 m	▽ ^O 2,9 km ☑ 8 PK ☑ 35 m
K60	 ✓^O 2,9 km ☑ 13 PK ☑ 60 m 	▽ ^O 3,8 km ☑ 9 PK ☑ 75 m	▽ ^O 2,9 km ☑ 8 PK ☑ 35 m
K65	 ✓^O 2,7 km ☑ 11 PK ☑ 55 m 	▽ ^O 3,4 km ☑ 9 PK ☑ 75 m	▽ ^O 2,6 km ☑ 10 PK ☑ 40 m
K70	▽ ^O 2,7 km	▽ ^O 3,4 km	▽ ^Ϙ 2,6 km
	☑ 11 PK	☑ 9 PK	☑ 10 PK
	☑ 55 m	☑ 75 m	☑ 40 m
K75	 ✓^O 1,8 km ✓ 8 PK ✓ 40 m 	▽ ^O 2,6 km ☑ 7 PK ☑ 60 m	▽ ^O 1,9 km ☑ 7 PK ☑ 30 m
M10	▽ ^O 2,0 km	▽ ^O 2,7 km	▽ ^O 2,3 km
	8 PK	☑ 9 PK	☑ 8 PK
	35 m	☑ 55 m	☑ 30 m
M12	 ✓^O 2,3 km ✓ 10 PK ✓ 50 m 	▽ ^O 3,3 km ☑ 11 PK ☑ 60 m	▽ ^O 2,7 km ☑ 8 PK ☑ 40 m
M14	∽ ^O 3,7 km	▽ ^O 4,7 km	▽ ^O 3,8 km
	☑ 14 PK	☑ 9 PK	☑ 9 PK
	☑ 80 m	☑ 80 m	☑ 60 m
M16	▽ ^Ϙ 4,0 km	▽ ^O 6,6 km	▽ ^Ϙ 5,6 km
	☑ 16 PK	☑ 16 PK	☑ 14 PK
	☑ 85 m	☑ 120 m	☑ 85 m
M18	▽ ^O 4,4 km	▽ ^O 7,8 km	▽ ^O 6,4 km
	☑ 19 PK	☑ 18 PK	☑ 17 PK
	☑ 105 m	☑ 125 m	☑ 115 m
M20	 ✓[•] 4,9 km ✓ 20 PK ✓ 110 m 	▽ ^Ϙ 9,3 km ☑ 20 PK ☑ 160 m	♥ [©] 7,2 km ☑ 20 PK ☑ 125 m



	1/3	2/3	3/3
	ZIMNA	JEZIORO	JEZIORO
	WODA	KRAWNO	SŁUPEK
M21	▽ ^O 5,1 km	▽ ^O 8,4 km	▽ ^O 7,1 km
	☑ 23 PK	☑ 18 PK	☑ 18 PK
	☑ 110 m	☑ 160 m	☑ 120 m
M21E	 ✓ 6,3 km ✓ 23 PK ✓ 145 m 	▽ ^O 12,7 km ☑ 25 PK ☑ 215 m	▽ ^O 9,2 km ☑ 25 PK ☑ 165 m
M35	 ✓[●] 4,9 km ✓ 20 PK ✓ 110 m 	▽ ^O 9,3 km ☑ 20 PK ☑ 160 m	 ✓^O 7,2 km ☑ 20 PK ☑ 125 m
M40	 ✓[●] 4,7 km ☑ 18 PK ☑ 95 m 	▽ ^O 8,5 km ☑ 18 PK ☑ 140 m	▽ ^O 6,4 km ☑ 15 PK ☑ 110 m
M45	∽ ^O 4,1 km	▽ ^O 7,2 km	▽ ^Ϙ 5,5 km
	☑ 17 PK	☑ 16 PK	☑ 18 PK
	☑ 90 m	☑ 120 m	☑ 95 m
M50	∽ ^O 4,0 km	▽ ^O 6,7 km	▽ ^O 5,7 km
	☑ 17 PK	☑ 15 PK	☑ 15 PK
	☑ 90 m	☑ 120 m	☑ 95 m
M55	∽ ^O 3,8 km	▽ ^O 5,1 km	▽ ^Ϙ 4,8 km
	☑ 15 PK	☑ 13 PK	☑ 12 PK
	☑ 90 m	☑ 100 m	☑ 80 m
M60	∽ ^O 3,5 km	▽ ^O 4,5 km	▽ ^Ϙ 4,4 km
	☑ 14 PK	☑ 12 PK	☑ 12 PK
	☑ 70 m	☑ 95 m	☑ 70 m
M65	▽ ^O 3,2 km	▽ ^Ϙ 4,0 km	▽ ^Ϙ 3,2 km
	☑ 13 PK	☑ 9 PK	☑ 9 PK
	☑ 65 m	☑ 75 m	☑ 45 m
M70	 ✓^O 2,9 km ✓ 13 PK ✓ 60 m 		 ✓^O 2,9 km ✓ 8 PK ✓ 35 m
M75	 ✓^O 2,7 km ✓ 11 PK ✓ 55 m 	∽ [©] 3,4 km ☑ 9 PK ☑ 75 m	☞ ^Ϙ 2,6 km ☑ 10 PK ☑ 40 m
RODZINNA	 ✓^O 1,9 km ✓ 6 PK ✓ 35 m 	☞ [●] 1,7 km ☑ 7 PK ☑ 40 m	▽ ^O 2,1 km ☑ 5 PK ☑ 30 m



	1/3 ZIMNA WODA	2/3 JEZIORO KRAWNO	3/3 JEZIORO SŁUPEK
ENKA	 ✓^O 1,9 km ✓ 6 PK ✓ 35 m 	∽ ^O 1,7 km ☑ 6 PK ☑ 40 m	▽ ^Ϙ 2,1 km ☑ 5 PK ☑ 45 m
KRÓTKA	 ✓^O 1,9 km ✓ 8 PK ✓ 40 m 	▽ ^O 2,7 km ☑ 8 PK ☑ 50 m	▽ ^O 2,5 km ☑ 8 PK ☑ 35 m
ŚREDNIA	∽ ^O 3,0 km ☑ 11 PK ☑ 60 m	▽ ^O 4,1 km ☑ 10 PK ☑ 80 m	▽ ^Ϙ 3,4 km ☑ 12 PK ☑ 55 m
CHALLENGE	 ✓^O 3,2 km ✓ 12 PK ✓ 70 m 	▽ ^Ϙ 4,1 km ☑ 12 PK ☑ 85 m	▽ ^Ϙ 4,0 km ☑ 12 PK ☑ 65 m
ULTRA	 ✓^O 3,9 km ☑ 13 PK ☑ 80 m 	▽ ^Ϙ 5,7 km ☑ 13 PK ☑ 130 m	 ✓^O 5,1 km ✓ 14 PK ✓ 80 m

SPONSORS



4-6.07.2025

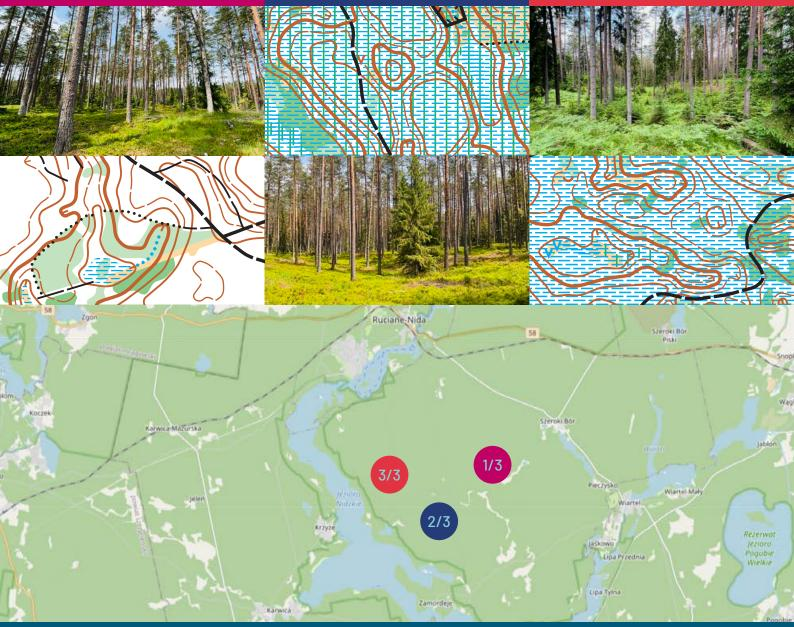




JEZIORO MAŁZY

ZAMORDEJE MAŁE long distance 28.06.2026 3/3 JEZIORO NIDZKIE

middle distance 27.06.2026 hasing start 29.06.2026







1/4 Sokolica

middle distance 31.07.2025



long distance 1.08.2025 Kozie Siodło

3/4

middle distance 2.08.2025 474 **Grabina**

chasing start 3.08.2025

